

ALTERNATIVE SITE ANALYSIS

PROPOSED UPPER'S QUARRY City of Niagara Falls

Date:

October 2021 (revised August 2023)

Prepared for:

Walker Aggregates Inc.

Prepared by:

MacNaughton Hermsen Britton Clarkson Planning Limited (MHBC)

7050 Weston Road, Suite 230 Woodbridge ON L4L 8G7 T: 905 761 5588 (x216)

F: 905 761 5589

Our File: 9811V



REVISION TRACKER

No.	Date	Section	Change/Revision		
1.	August, 2023	Section 2.1	Wording revised to indicate that the alternative sites are		
		and 3.0	considered "less suitable" than the Uppers site.		
2.		Section 2.1 and 2.2	Rationale for excluding additional mineral aggregate		
			resources areas (stone resources) identified in the ROP		
			within the market area from the analysis.		
3.		Figures	Figure included in the report showing the mineral aggregate		
			resources areas in the Study Area (Schedule H in the		
			Region's Official Plan) – New Figure 6.		
4.			Figure included showing the CLI mapping in the broader		
			Study Area – New Figure 9.		
5.			New figure included to reflect the recently approved ROP		
			(Schedule F – Agricultural Land Base) – New Figure 7a.		
6.			Renumber remaining Figures		

FIGURES

Figure 1:	Location Map
Figure 2:	Surrounding Land Use
Figure 3:	Subject Lands, MNRF Mapping
Figure 4:	Subject Lands, Soil Classification
Figure 5:	Alternative Site Analysis Market Area
Figure 6:	Potential Resource Areas (Stone) within Market Area
Figure 7:	Alternative Site Analysis Study Area
Figure 8:	Potential Resource Areas (Stone) within Study Area
Figure 9:	Study Area, Soil Classification
Figure 10:	Alternative Site Areas
Figure 11:	Provincial Agricultural System Mapping
Figure 12:	Provincial Natural Heritage System Mapping
Figure 13:	Alternative Site Area 1, Location Map
Figure 14:	Alternative Site Area 1, MNRF Mapping
Figure 15:	Alternative Site Area 1, Soil Classification
Figure 16:	Alternative Site Area 2, Location Map
Figure 17:	Alternative Site Area 2, MNRF Mapping
Figure 18:	Alternative Site Area 2, Soil Classification

EXECUTIVE SUMMARY

MHBC was retained by Walker Aggregates Inc. (Walker) to prepare an Alternative Site Analysis (ASA) in relation to a proposed mineral aggregate operation on lands identified as a bedrock resource area within the City of Niagara Falls. The lands are described as Part of Lots 119, 120, 136 and 137 in the former Township of Stamford, now in the City of Niagara Falls, Region of Niagara.

The proposed amendment lands also include Upper's Lane lying between Thorold Townline Road and Beechwood Road and the unopened road allowance between Township Lots 120 & 136 in the former Township of Stamford, now in the City of Niagara Falls, Region of Niagara lands.

The ASA has been prepared as background to the applications submitted by Walker for a Class 'A' Licence (Category 2 – Quarry Below Water) under the *Aggregate Resources Act* and Amendments to the Niagara Region Official Plan, City of Niagara Falls Official Plan and Zoning By-law under the *Planning Act* in order to permit the proposed aggregate extraction operation on the subject lands.

The main purpose of the ASA is to assess compliance with Policy 2.5.4.1 of the Provincial Policy Statement (PPS). In this case, a substantial amount of bedrock resource is present in this area below the water table, making rehabilitation to an agricultural condition unfeasible. As the subject lands are also considered a prime agricultural areas, on prime agricultural land, it must be demonstrated that other alternatives have been considered by Walker and found to be unsuitable.

In determining the overall study area and potential alternative sites, Walker identified a geographic area to situate a new quarry to replace the depleting nearby Walker Brothers Quarry which is just over 2 kms away ("Market Area"). From this Market Area, lands within Urban Areas and Unique Agricultural Areas have been removed that are not suitable for a quarry when compared to the subject lands. This refines the Market Area into a 'Study Area'.

Within the Study Area, three (3) areas were identified as "Potential Stone Resource Areas", including: (i) the proposed Upper's Quarry site; (ii) Alternative Site Area 1; and (iii) Alternative Site Area 2.

Based on the research and evaluation undertaken, Alternative Site Area 1 and Alternative Site Area 2 were found to be unsuitable in comparison to the proposed site for the reasons identified under section 2.2 and 3.0 of this report. Accordingly, it is concluded that the proposed Upper's Quarry is consistent with Policy 2.5.4.1 of the Provincial Policy Statement.

1.0 INTRODUCTION

Walker Aggregates Inc. (herein "Walker") is applying for a Class A (Quarry Below Water) licence under the *Aggregate Resources Act (ARA)* on lands assembled by Walker at Thorold Townline Road (Part Lots 119, 120, 136 and 137 in the former Township of Stamford, now in the City of Niagara, Region of Niagara.

Walker is also applying for amendments to the Niagara Region Official Plan, the City of Niagara Falls Official Plan and the City of Niagara Falls Zoning By-law under the *Planning Act* to permit the mineral aggregate quarry operation on the "proposed quarry site" or "subject lands" (shown on Figure 1). The proposed amendment lands include Upper's Lane lying between Thorold Townline Road and Beechwood Road and the unopened road allowance between Township Lots 120 & 136 in the former Township of Stamford, now in the City of Niagara Falls, Region of Niagara lands.

The primary intent of the proposed Upper's Quarry is to continue to secure an ongoing supply of high quality bedrock resources within Niagara Region and the City of Niagara Falls for the long term, as the supply of bedrock at the nearby Quarry will be depleted in the not too distant future.

1.1 **PURPOSE**

The purpose of this Alternative Site Analysis Report is to assess compliance with Policy 2.5.4.1 of the Provincial Policy Statement (PPS) specifically, which states:

2.5.4.1 In *prime agricultural areas*, on *prime agricultural land*, extraction of *mineral aggregate resources* is permitted as an interim use provided that the site will be rehabilitated back to an *agricultural condition*.

Complete rehabilitation to an agricultural condition is not required if:

 a) outside of a specialty crop area, there is a substantial quantity of mineral aggregate resources below the water table warranting extraction, or the depth of planned extraction in a quarry makes restoration of pre-extraction agricultural capability unfeasible;

- in a specialty crop area, there is a substantial quantity of high quality mineral aggregate resources below the water table warranting extraction, and the depth of planned extraction makes restoration of pre-extraction agricultural capability unfeasible;
- c) other alternatives have been considered by the applicant and found unsuitable. The consideration of other alternatives shall include resources in areas of Canada Land Inventory Class 4 through 7 lands, resources on lands identified as designated growth areas, and resources on prime agricultural lands where rehabilitation is feasible. Where no other alternatives are found, prime agricultural lands shall be protected in this order of priority: specialty crop areas, Canada Land Inventory Class 1, 2 and 3 lands; and
- d) agricultural rehabilitation in remaining areas is maximized.

The subject lands are situated on prime agricultural lands within a prime agricultural area. The subject lands are not situated within a specialty crop area.

In this instance, there is a substantial quantity of high quality bedrock situated approximately 30 to 40 m below the water table making restoration of pre-extraction agricultural capability unfeasible. The after use for the majority of the proposed quarry will result in the formation of primarily a series of lakes together with naturalized/forested areas on the subject lands and additional compensation plantings on other 'buffer' lands owned by Walker situated outside of the prime agricultural area.

Therefore, to comply with policy 2.5.4.1(c), it must be demonstrated that other alternatives have been considered by Walker and found to be unsuitable.

1.2 **DESCRIPTION OF SUBJECT LANDS**

The subject lands are situated between Thorold Townline Road and Beechwood Road, south of Beaverdams Road and north of Lundy's Lane in the City of Niagara Falls. The subject lands are just over 2 kms south of the Walker Brothers Quarry, also using Thorold Townline Road as a haul route (see **Figure 1**).

The area proposed to be licenced is 103.6 ha (256 acres) and the proposed extraction area is 89.1 ha (220.2 acres). A portion of Upper's Lane and an unopened road allowance (between Lots 120 and 136) currently bisect the proposed quarry site into three extraction areas.

Walker also purchased 31.6 ha (78.1 acres) of land immediately west of the proposed quarry site within the City of Thorold, which are intended to be used in part for environmental enhancement purposes. These 'buffer' lands are situated along Thorold Townline Road, west of the subject lands, within the City of Thorold Urban Area and are designated 'Employment –

Light Industrial' and 'Employment – Prestige Industrial' in the Rolling Meadows Secondary Plan Area.

The surrounding land uses are illustrated on **Figure 2** and include:

North: Three rural residential dwellings are located to the north of the proposed quarry and south of Beaverdams Road (between Thorold Townline Road and Beechwood Road) with the remainder of the landscape consisting of agricultural lands, a golf course and natural open space. The Trans Canada Pipeline (TCP) is situated north and west of the proposed quarry site, generally running southwest to northeast, with a small portion of the pipeline corridor intercepting the far northwest corner of the quarry site.

South: Directly south of the proposed quarry site is a hydro corridor running between Thorold Townline Road and Beechwood Road (and beyond). Agricultural (including a winery), two rural residential dwellings and a social club (Italo-Canadian Centennial Club) exist south of the hydro corridor and Lundy's Lane is beyond.

East: Beechwood Road runs along the easterly limit of the quarry with exception of a community church (Bible Baptist Church). The church property is situated immediately east of the site between Beechwood Road and the proposed quarry. It is noted that Walker and owners of the Bible Baptist Church have entered into an agreement with each other wherein the Church acknowledges the proposed quarry and will not object to its approval in the proposed location. Otherwise, uses are primarily agricultural together with rural residential dwellings along Beechwood and a rural office/business to the northeast along Beaverdams Road.

East of Beechwood Road and southeast of the proposed extraction limit is a driving range and the Urban Area boundary of the City of Niagara Falls, including an existing residential subdivision.

West: Directly west of the proposed quarry site is Thorold Townline Road, which demarks the boundary between the City of Niagara Falls and the City of Thorold. Within the City of Thorold, future employment lands within the Rolling Meadows Secondary Plan are planned immediately west of Thorold Townline Road. Lands along Thorold Townline Road are also identified as 'Aggregate Impact Area' in the Secondary Plan. Currently, immediately west of the proposed quarry site on the west side of Thorold Townline Road, there is a paintball facility and a cricket club.

The proposed extraction area is primarily agricultural in nature. The site is bisected by an unnamed intermittent tributary to Beaverdams Creek ("existing watercourse"), which runs from south to north crossing under Upper's Lane via a culvert. A woodlot, approximately 2 ha (5 acres) in size, is situated along Thorold Townline Road, south of Upper's Lane. The topography of the subject lands is gently rolling, with the lowest elevation at ± 178 masl in the watercourse valley and the highest elevation at ± 184 masl generally in the southeast corner of the site (see **Figure 3**).

Three (3) dwellings with accessory structures remain situated on the lands to be extracted and will be removed eventually, if the proposed licence is approved.

The subject lands are mainly comprised of Class 3 soils, with other smaller portions comprised of Class 2 and Class 5 (see **Figure 4**).

As confirmed through borehole testing, the subject lands contain high quality bedrock resources with a maximum depth of 45 m (corresponding to the depth of the Gasport dolostone of the Lockport Group formation). These resources will provide decades of high quality aggregate supply for the Niagara Region construction industry.

2.0 ALTERNATIVE SITE ANALYSIS

2.1 IDENTIFICATION OF MARKET AREA AND STUDY AREA

In determining the overall study area and potential alternative sites, Walker identified a geographic area to situate a new quarry to replace the depleting nearby Walker Brothers Quarry which is just over 2 kms away ("Market Area"). The Market Area includes the following lands in the City of Niagara Falls, City of Thorold and City of Welland and is illustrated on **Figure 5**:

- i) south of the Niagara Escarpment Plan and Greenbelt Plan areas;
- ii) west of the Niagara River;
- iii) north of the City of Port Colborne and Town of Fort Erie municipal boundaries; and
- iv) east of the Welland Canal.

Figure 6 shows the mineral aggregate areas (Schedule D1, Niagara Region Official Plan) that are identified within the Market Area.

The following areas were excluded from the Market Area and from further consideration due to the physical, environmental, planning policy constraints and approval process that apply and make them less suitable in comparison to the subject lands:

- Lands designated "Urban Area" in the Niagara Region OP have been excluded; and
- Lands designated "Unique Agricultural Areas" (i.e., Specialty Crop Lands) in the Niagara Region OP have been excluded.

As such, the extent of the resulting "Study Area" for the purposes of this analysis is shown on **Figure 7**.

2.2 IDENTIFICATION / EVALUATION OF ALTERNATIVE SITES WITHIN STUDY AREA

The Study Area was overlaid onto the Schedule D1 (Potential Resource Areas: Stone) of the Niagara Region OP to identify where resource areas for bedrock are situated. As illustrated on **Figure 8**, three (3) potential resource areas (stone) are identified within the northerly portion of the Study Area, including the subject lands and two alternative Site Areas.

As a quarry must locate where quality bedrock resource is present, the remaining analysis focuses on the three (3) potential resources areas, including the Subject Lands, that are identified within the Study Area.

Figure 9 shows the Soil Classifications of lands within the Market Area.

Lands designated "Rural Area" in the Niagara Region OP is the first option to evaluate when considering alternative sites for a future mineral aggregate quarry operation, as these represent lands with poor quality soils with limited to no capability for agricultural uses.

As shown on **Figure 10**, Site Area 1 is designated "Rural Area" and Site Area 2 and the subject lands are designated "Good General Agriculture" as per Schedule A (Regional Structure) of the Niagara Region Official Plan .

Figures 11 and 12 illustrate that Site Area 2 and the subject lands have been identified as part of the Provincial 'Agricultural System' and a large portion of Site Area 1 has been identified as part of the Provincial Natural Heritage System relative to the Greater Golden Horseshoe Growth Plan.

The following provides further details of each of the two Alternative Sites and a comparison of each Site Area with the subject lands.

2.2.1 Alternative Site Area 1 ("Site Area 1")

Site Area 1 is approximately 43.93 ha (108.55 ac) in total area and is designated Rural Area. Site 1 is not identified as Prime Agricultural Area, Candidate Area or Specialty Crop Area by the Province, Region or the City. However, a majority of Site Area 1 (northwest and central portion) is identified within the Provincial Natural Heritage System (NHS) (**Figure 12**).

Policy 4.2.8.2 of the Growth Plan poses a significant policy constraint to new mineral aggregate operations in the Provincial NHS. This policy prohibits new mineral aggregate operations that are within the Provincial NHS in the following features:

significant wetlands;

- habitat of endangered species and threatened species; and
- significant woodlands (unless the woodland is occupied by young plantation or early successional habitat).

Furthermore, as shown on **Figure 13**, the Site Area 1 lands are comprised of a number of rural industrial uses to the south (i.e. lafrate Machine Works, Thorold Auto Parts and Recycling, readymix operation, truck terminal, etc.), a wooded area and waterbody in the central portion of the lands, and are generally bounded by Thorold Stone Road to the north, Beaverdams Road to the south, Thorold Townline Road to the east and Davis Road to the west. Thorold Stone Road (i.e. Regional Road 57) also bisects the Site Area 1 lands in an east-west manner.

Land uses generally surrounding Site Area 1 include (but are not limited to) rural industrial operations to the north and east (i.e. Abitibi-Consolidated Inc. (a paper mill), Northland Power, Niagara Fleet Garage, etc.) and the Beechwood Golf and Social House, and agricultural uses to the west and Beaverdams Road / Beaverdams Creek to the south.

As identified by MNRF mapping, portions of Site Area 1 are identified as "Woodland" and "Non-Provincially Significant Wetland Evaluated" (**Figure 14**).

A "Hydro Line, Communication, or Unknown Transition Line" also runs through the middle of these lands (also shown on **Figure 14**).

Site Area 1 contains a range of Class 2 and 3 soils and areas around the waterbody feature are 'not mapped' (**Figure 15**).

In summary, the Site Area 1 lands are largely fragmented by the Provincial Natural Heritage System identified in the central portion of the lands, by Thorold Stone Road (Regional Road 57) in the northern section of the lands, as well as a hydro line or other transition line in the middle of Site Area 1. Furthermore, the lands are comprised of a number of existing rural industrial uses (in association with the Welland Canal) in the south that may result in land consolidation challenging if property owners are not willing to sell or lease their lands.

Given the amount of fragmentation and the number of established and active industrial land uses situated within Site 1, the ability to acquire a sizeable mass of land required for a quarry is not feasible.

For these reasons, Site Area 1 is not considered suitable for the development of a quarry when compared to the subject lands.

2.2.2 Alternative Site Area 2 ("Site Area 2")

Site Area 2 is generally located immediately west of the City of Niagara Falls Urban Area boundary, north of Thorold Stone Road (i.e. Regional Road 57), south of Mountain Road (i.e. Regional Road 101) and east of Taylor Road. Site Area 2 is approximately 209.33 ha (517.25 ac) in total area. This Site Area is generally surrounded by agricultural uses to the north and south, an existing residential subdivision (within an Urban Area) to the east and the existing Walker Brothers Quarry to the west (see **Figure 16**).

Similar to the subject lands, Site Area 2 is designated "Good General Agriculture Area" by the Region and the City and "Prime Agricultural Area" by the Province.

With respect to natural environment, no portion of the Site Area 2 lands is within the Provincial Natural Heritage System.

Although the Site Area 2 lands are located immediately east of the existing Walker Brothers Quarry (WBQ) operation, Walker has not pursued an expansion of the WBQ operation into the Site 2 lands. This is primarily due to the results of borehole testing by WSP which found that concrete stone resource is not present in Area 2 as it is in the proposed Upper's Quarry site and the resource is thinner (i.e. less tonnes per acre). Therefore, the aggregate resource situated within the Site Area 2 lands is of lesser quality than resources present within the proposed Upper's Quarry lands.

Site Area 2 does not have direct access to any Regional Road (**Figure 7**). Lands west of Garner Road may potentially access Taylor Road via the existing WBQ. Otherwise, Garner Road and Kalar Road, both local roads, would need to be used as haul routes. There are several rural residential dwellings/lots that exist along both Garner Road and Kalar Road, within and adjacent to Site Area 2.

There are three (3) distinct areas generally located within the southwest, central and northeast sections of the lands that are identified by the Province as "Non-Provincially Significant Wetlands" and "Woodlands" (see **Figure 17**). This Figure also shows that a "Hydro Line, Communication, or Unknown Transition Line" corridor runs through the Site 2 lands in an east-west fashion, thereby creating further fragmentation of these lands.

Site Area 2 contains both Class 2 and 3 soils and overall has a higher agricultural priority than the other two alternative sites (**Figure 18**).

In summary, when collectively considering all of the factors noted above, Site Area 2 is not considered suitable for the development of a quarry when compared to the subject lands:

• The aggregate resource situated within the Site Area 2 lands is of lesser quality than resources present within the <u>proposed</u> Upper's Quarry lands;

- Site Area 2 does not have direct access to any Regional Road;
- Natural environment features are present on a significant portion of the Site 2 lands both west and east of Garner Road; and,
- The proximity and number of existing rural residential dwellings within the area that would require acquisitions and willingness of multiple landowners to sell.

3.0 conclusions

- 1. Based on this analysis and as per Section 2.5.4.1 of the PPS, Walker has considered other alternative sites within the geographic area that Walker identified to replace the depleting Walker Brothers Quarry which is located just over 2 kms north of the proposed Upper's Quarry.
- 2. In determining the overall study area and potential alternative sites, Walker identified a geographic area to situate a new quarry to replace the depleting nearby Walker Brothers Quarry which is just over 2 kms away ("Market Area"). The Market Area includes the following lands in the City of Niagara Falls, City of Thorold and City of Welland and is illustrated on **Figure 5**:
 - a. south of the Niagara Escarpment Plan and Greenbelt Plan areas;
 - b. west of the Niagara River;
 - c. north of the City of Port Colborne and Town of Fort Erie municipal boundaries; and
 - d. east of the Welland Canal.
- 3. The Study Area (**Figure 6**) was determined by excluding the following areas from the Market Area due to the physical, environmental, planning policy constraints and approval process that apply and make them less suitable in comparison to the subject lands:
 - Lands designated "Urban Area" in the Niagara Region OP have been excluded;
 and
 - Lands designated "Unique Agricultural Areas" (i.e., Specialty Crop Lands) in the Niagara Region OP have been excluded.
- 4. There are only three (3) areas identified as "Potential Stone Resource Areas" within the Study Area, including: (i) the proposed Upper's Quarry site; (ii) Alternative Site Area 1; and (iii) Alternative Site Area 2 (**Figure 8**).

- 5. Alternative Site Area 1 is not considered suitable by the applicant in comparison to the subject lands for the following reasons:
 - a. A large portion of the lands in this area are within the Provincial Natural Heritage System. Policy 4.2.8.2 of the Growth Plan poses a significant policy constraint to new mineral aggregate operations in the Provincial NHS. This policy prohibits new mineral aggregate operations that are within the Provincial NHS in the following features:
 - significant wetlands;
 - habitat of endangered species and threatened species; and
 - significant woodlands (unless the woodland is occupied by young plantation or early successional habitat).
 - b. Furthermore, this area is also largely fragmented by:
 - i. Thorold Stone Road (Regional Road 57) in the northern section of the lands,
 - ii. A hydro line or other transition line that crosses the middle of these lands
 - c. Furthermore, the lands are comprised of a number of existing rural industrial uses (in association with the Welland Canal) in the south that may result in land consolidation challenging if property owners are not willing to sell or lease their lands.
 - d. Given the presence of the Provincial NHS, the amount of fragmentation and the number of established and active industrial land uses situated in Site Area 1, the ability to acquire a sizeable mass of land required for a quarry is not feasible.
- 6. Alternative Site Area 2 is not considered suitable by the applicant in comparison to the subject lands for the following reasons:
 - a. Borehole testing completed by WSP to date has confirmed that the aggregate resource located within lands adjacent to the existing quarry is of lesser quality than the subject site;
 - b. There is no direct truck access to the aggregate resource area from a Regional Road (unlike the subject lands). Lands west of Garner Road may potentially access Taylor Road via the existing WBQ. Otherwise, Garner Road and Kalar Road (both local roads) would need to be used as haul routes. There are several rural residential dwellings/lots along both Garner Road and Kalar Road within and adjacent to Site Area 2;
 - c. The proximity and number of existing rural residential dwellings within the area that would require acquisition and willingness of multiple landowners to sell;

- d. These lands are highly fragmented by not only Garner Road and Kalar Road (in a north-south fashion), but also by a hydro corridor and a TransCanada pipeline;
- e. Site Area 2 contains both Class 2 and 3 soils and overall has a higher agricultural priority than the other two alternative sites.

In conclusion, Walker is proposing the Upper's Quarry to secure a future supply of bedrock resource. Other alternatives have been considered within the market area by the applicant and found other sites to be unsuitable in comparison to the proposed site for the reasons identified above. As a result, it is concluded that the proposed Upper's Quarry is consistent with Policy 2.5.4.1 of the Provincial Policy Statement.

Respectfully submitted,

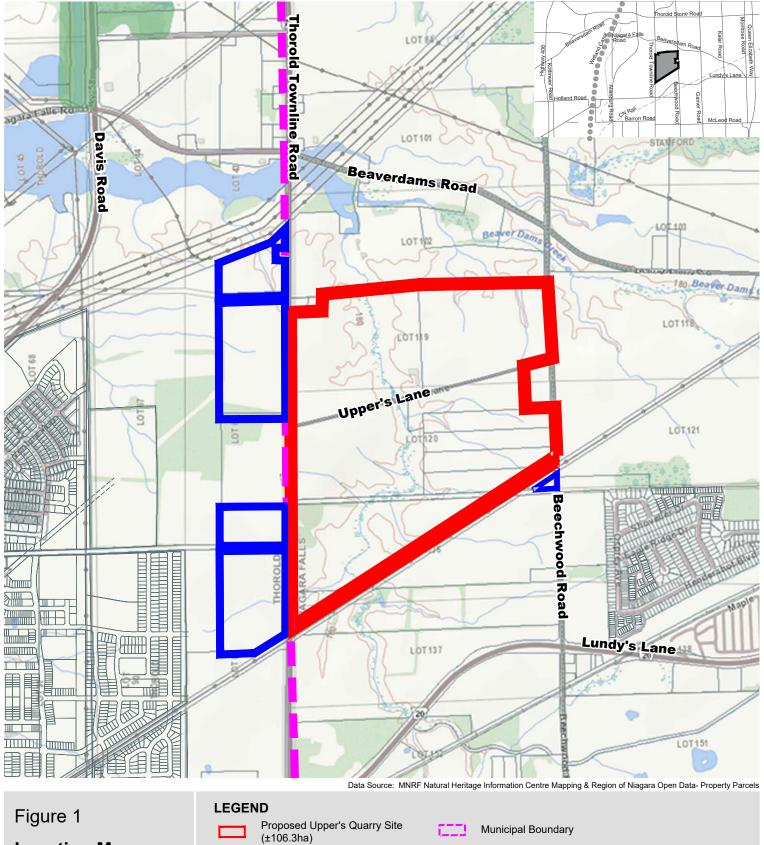
MHBC

Debra Walker, BES, MBA, MCIP, RPP

Ilia Wall

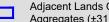
Partner

Brian Zeman, BES, MCIP, RPP Partner / President



Location Map

Upper's Quarry, City of Niagara Falls, Region of Niagara, Ontario



Adjacent Lands Owned by Walker Aggregates (±31.6 ha)



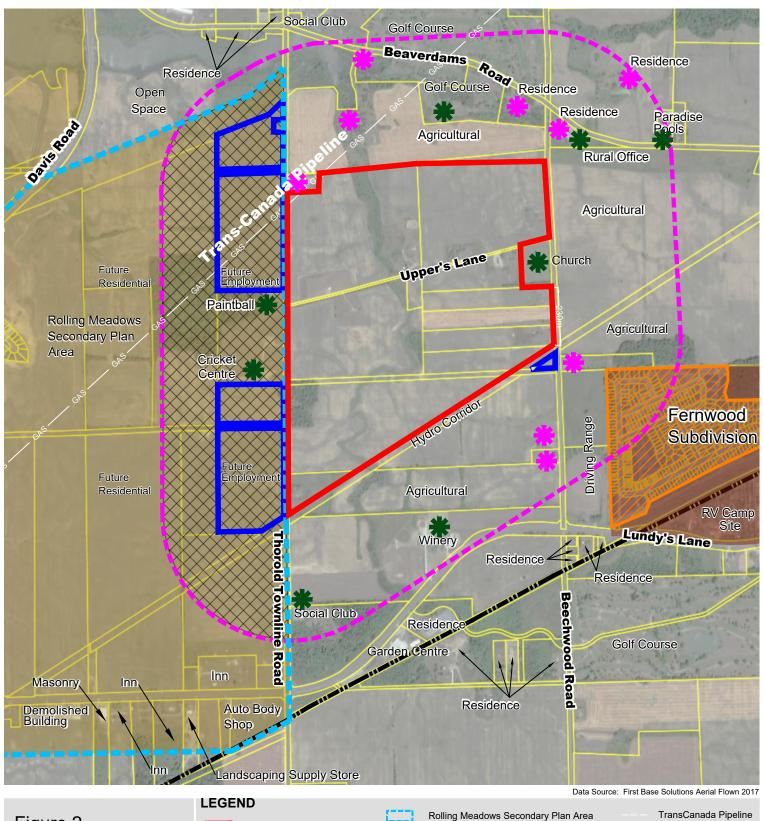
Property Line

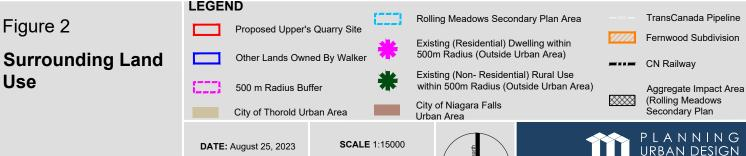
DATE: August 25, 2023

SCALE 1:15000







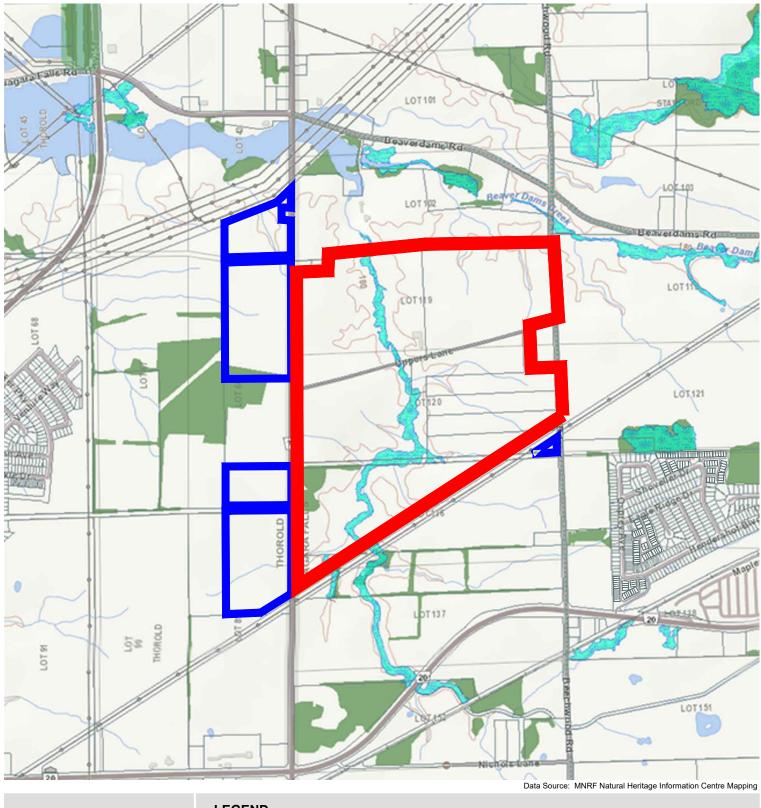


& LANDSCAPE

ARCHITECTURE

30-7050 WESTON ROAD WOODBRIDGE, ON, L4L 8G7 905 761 5588 F: 905 761 5589 | WWW.MHBCPLAN.COM

Upper's Quarry, City of Niagara Falls, Region of Niagara, Ontario

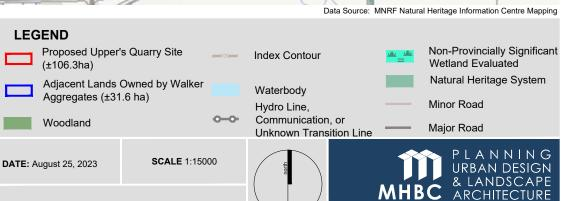




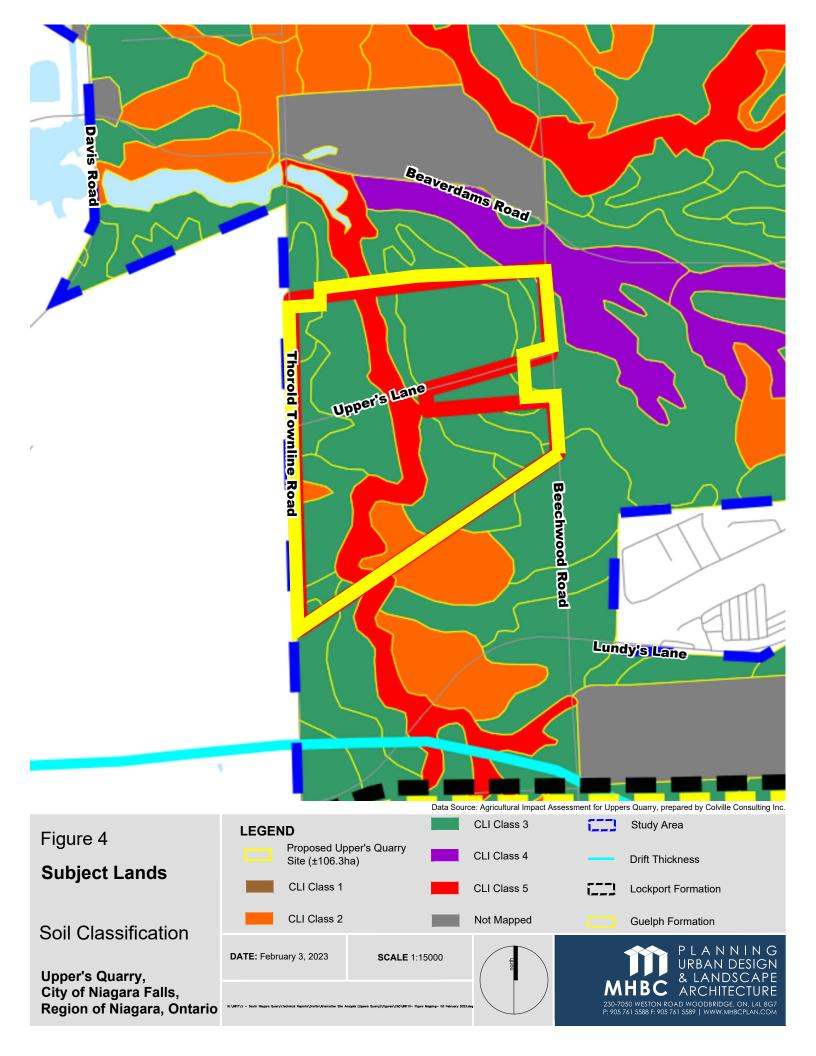
Proposed Upper's Quarry

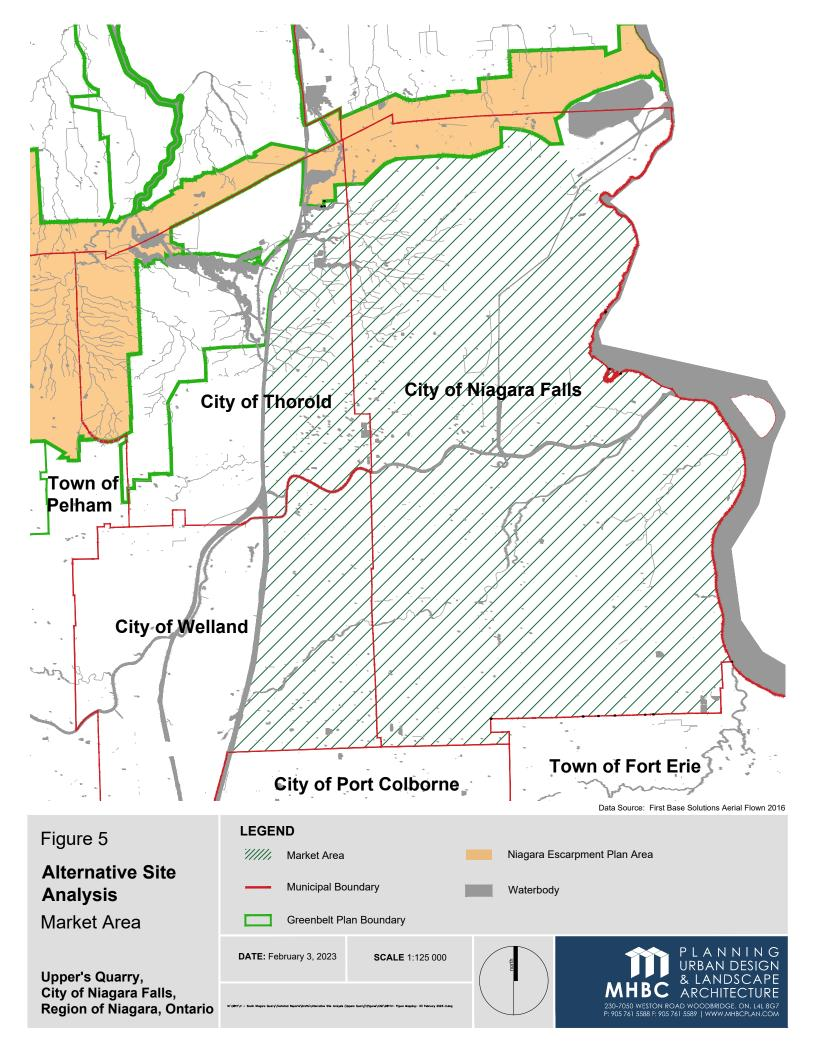
MNRF Natural Heritage Information Centre Mapping

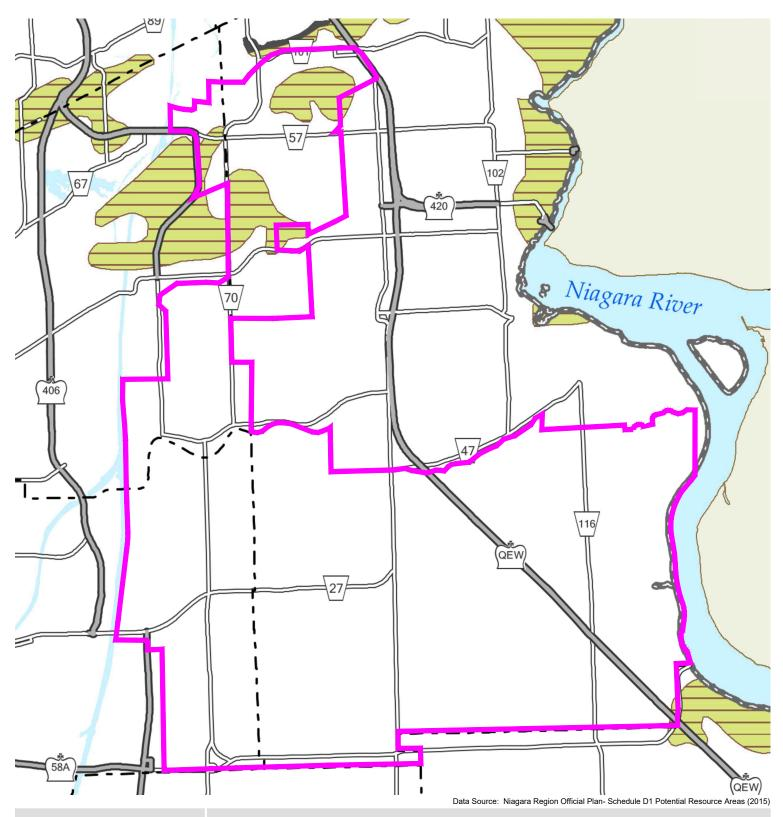
Upper's Quarry, City of Niagara Falls, Region of Niagara, Ontario



230-7050 WESTON ROAD WOODBRIDGE, ON, L4L 8G7 P: 905 761 5588 F: 905 761 5589 | WWW.MHBCPLAN.COM







Potential Resource Areas Within Study Area

Niagara Region Official Plan Schedule D1- Potential Resource Areas: Stone

Upper's Quarry, City of Niagara Falls, Region of Niagara, Ontario

LEGEND

Alternative Site Analysis Study Area

General Good Agriculture
Area (In Study Area)

Potential Resource Areas- Stone

Outcrop- Stone within 3' of Surface

Niagara Region

Municipal Boundary

Provincial Road

Regional Road

DATE: February 6, 2023

SCALE 1:100 000





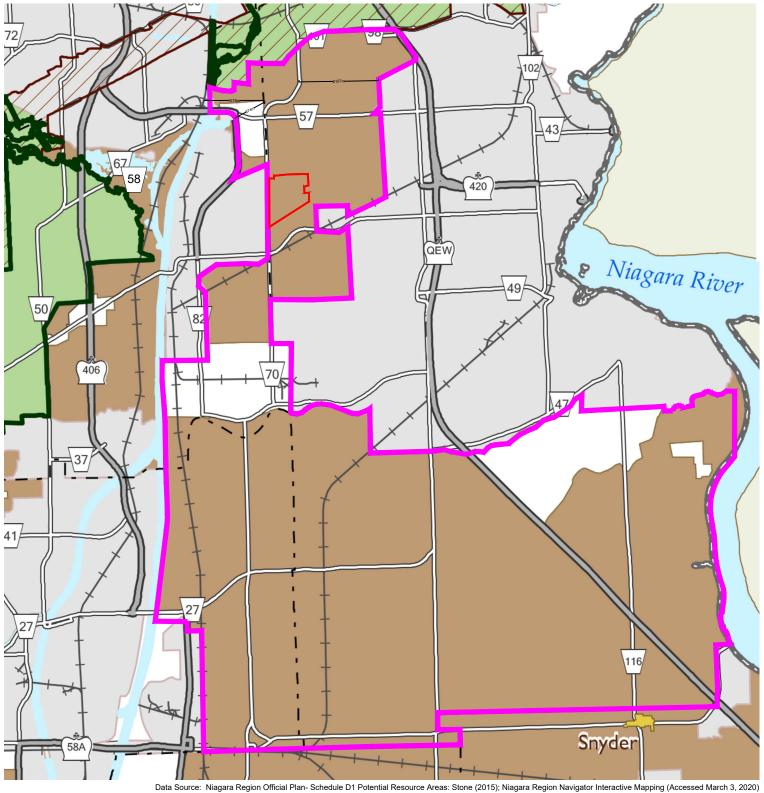


Figure 7
Alternative Site
Analysis Study Area

Schedule B Agricultural Land Base Niagara Region Official Plan

Upper's Quarry, City of Niagara Falls, Region of Niagara, Ontario

ource	e: Niagara Region Official Plar	n- Schedule D1 Potential	Resource Areas	s: Stone (2015); Niagai	ra Region Na	avigator Interactive Map	oing (Accessed	J March 3, 2020)
	LEGEND Proposed		Unique Ag	riculture Area		Good General Agriculture Area	=	Regional Road
	Quarry S (±106.3h		Niagara Escarpment Plan (NEP) Area Greenbelt Plan Area			Niagara Region	+++	Railway
ı	Study Are	ea			#1#1#1#	Municipal Boundary		
	Rural Are Urban Are				_	Provincial Road		
						11000		
	DATE: January 7, 2020		100 000	north			URBAN	NING DESIGN DSCAPE
	N: \8811\V - South Magare Quarry\Technical Reports\Drafts\Altern	ative Site Analysis (Uppers Quarry)\Figures\CAD\9811V-	Figure Mapping- 03 February 2023.dep			MHBC 230-7050 WESTON ROA	ARCHIT	ECTURE

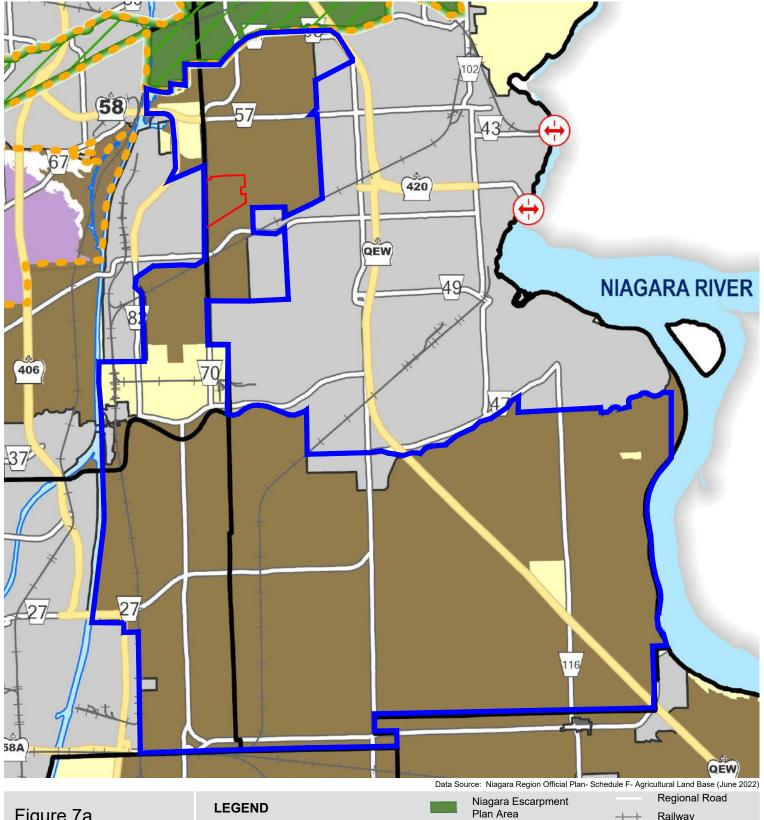


Figure 7a

Alternative Site Analysis Study Area

Niagara Region Official Plan Schedule F- Agricultural Land Base (Updated 2022)

Upper's Quarry, City of Niagara Falls, Region of Niagara, Ontario

Quarry Site (±106.3ha) Study Area Greenbelt Area Boundaries Specialty Crop Area DATE: February 6, 2023 **SCALE** 1:100 000

Proposed Upper's



Rural Lands

Urban Areas

Prime Agricultural Area



Railway

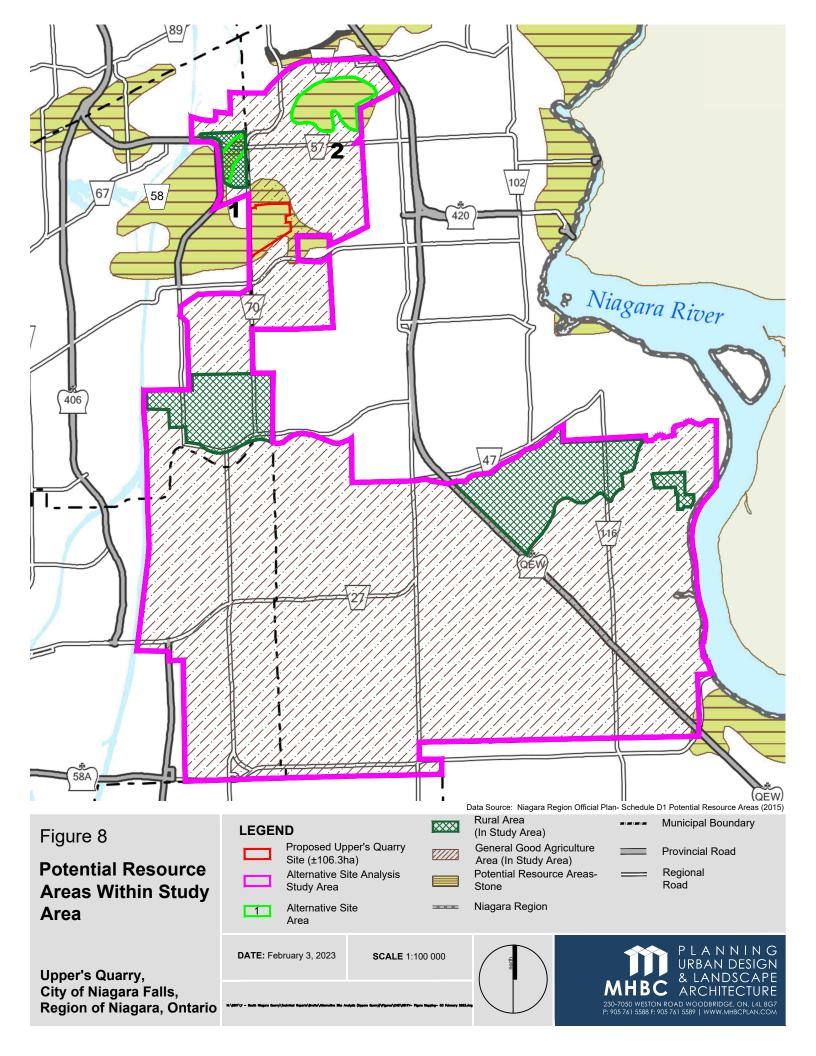
Municipal Boundaries

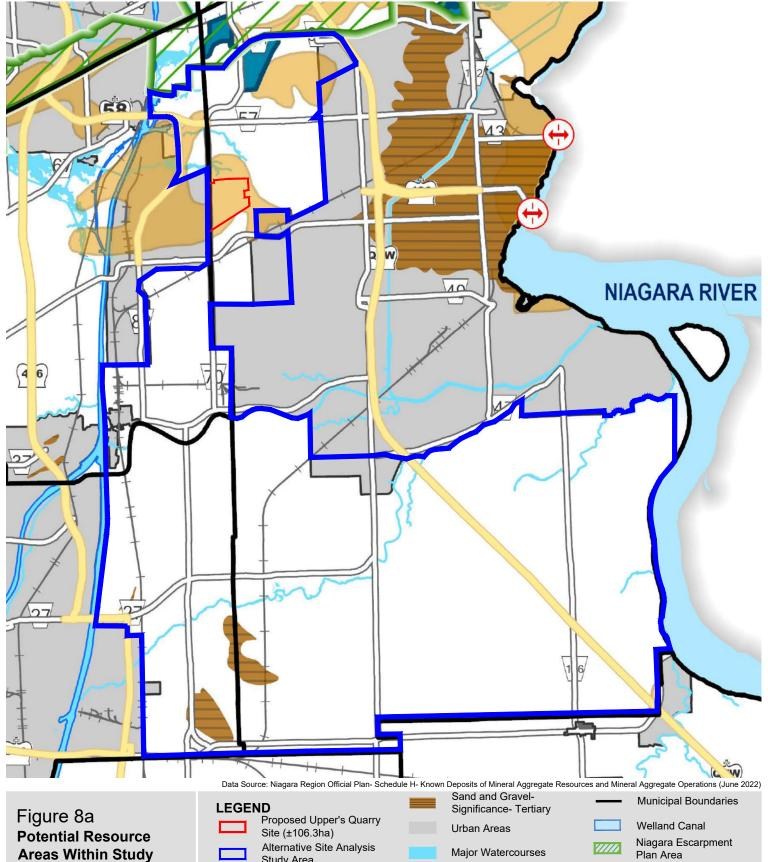
Niagara Escarpment

International Crossing

Welland Canal

Plan Area





Areas Within Study Area

Schedule H- Known Deposits of Mineral Aggregate Resources and Mineral **Aggregate Operations** (Updated 2022)

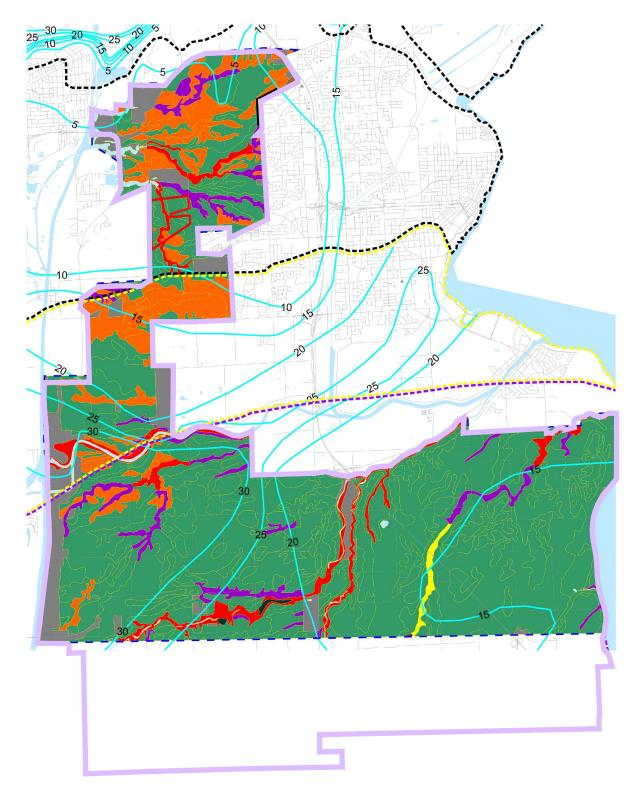
Upper's Quarry, City of Niagara Falls, Region of Niagara, Ontario

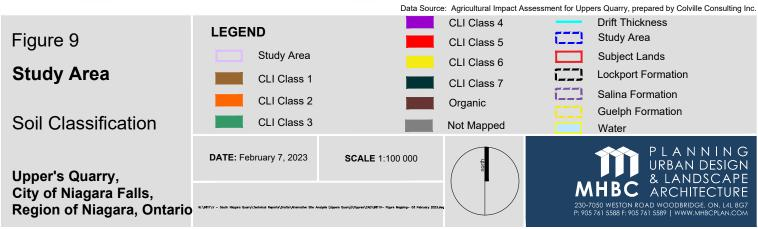


& LANDSCAPE

ARCHITECTURE

230-7050 WESTON ROAD WOODBRIDGE, ON, L4L 8G7 P: 905 761 5588 F: 905 761 5589 | WWW.MHBCPLAN.COM





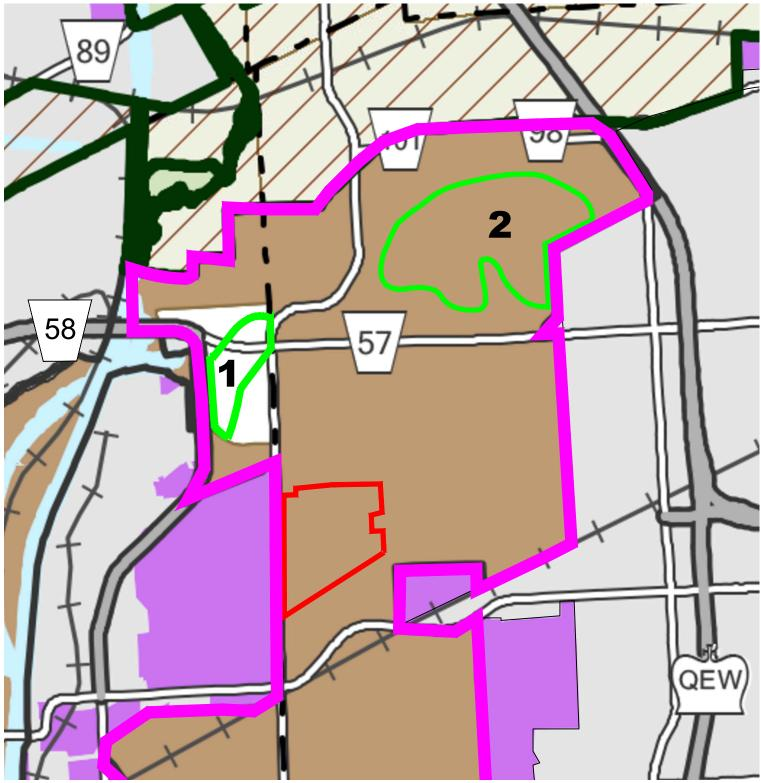


Figure 10 **Alternative Site Areas**

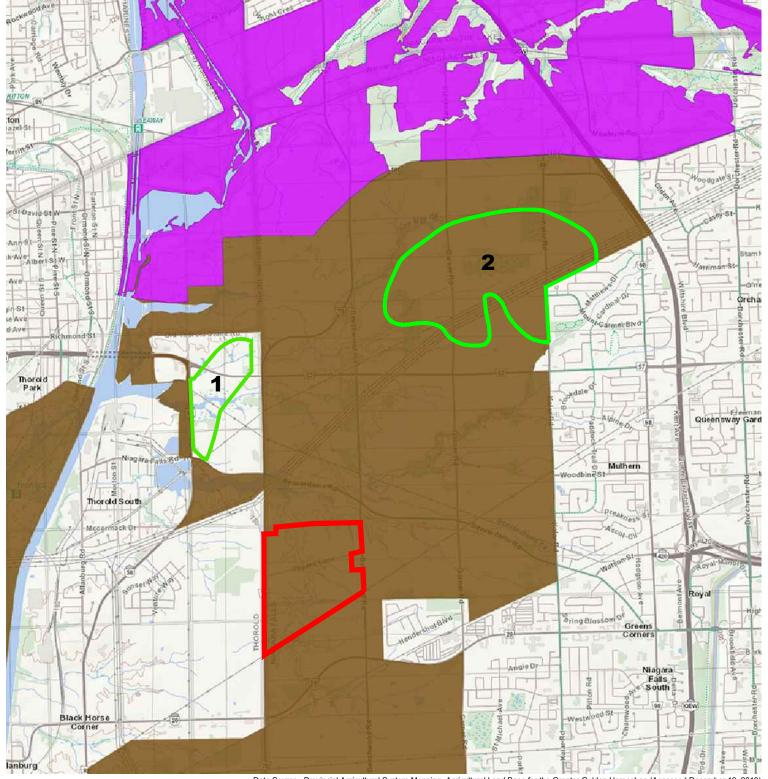
Schedule A Regional Structure Niagara Region Official Plan

Upper's Quarry, City of Niagara Falls, Region of Niagara, Ontario

Data Source: Niagara Region Official Plan- Schedule A- Regional Structure (2015); Niagara Region Navigator Interactive Mapping (Accessed March 3, 2020)

LEGEND Greenbelt Plan Provincial Rural Area Area Road Proposed Upper's Quarry Site (±106.3ha) Urban Area Boundary Good General Regional Agriculture Area Road Alternative Site **Designated Greenfield** Analysis Study Area Area Niagara Region Railway Niagara Escarpment Plan Alternative Site (NEP) Area Municipal Boundary Area DATE: February 3, 2023 **SCALE** 1:40 000





Data Source: Provincial Agricultural System Mapping- Agricultural Land Base for the Greater Golden Horseshoe (Accessed December 19, 2019)

Provincial Agricultural System Mapping

Agricultural Land Base for the Greater Golden Horseshoe

Upper's Quarry, City of Niagara Falls, Region of Niagara, Ontario

LEGEND

Proposed Upper's Quarry Site (±106.3ha)

Specialty Crop Area

Alternative Site Area

Prime Agriculture Area

DATE: February 3, 2023

SCALE 1:40 000





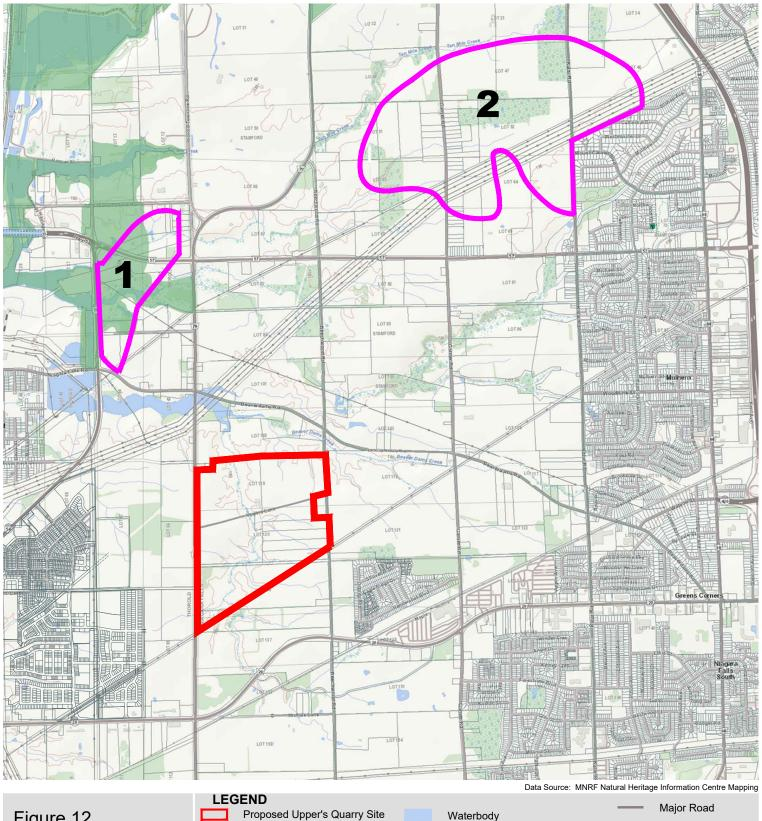
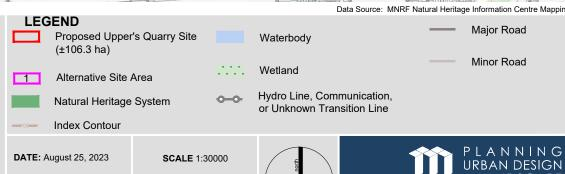


Figure 12

Provincial Natural Heritage System Mapping

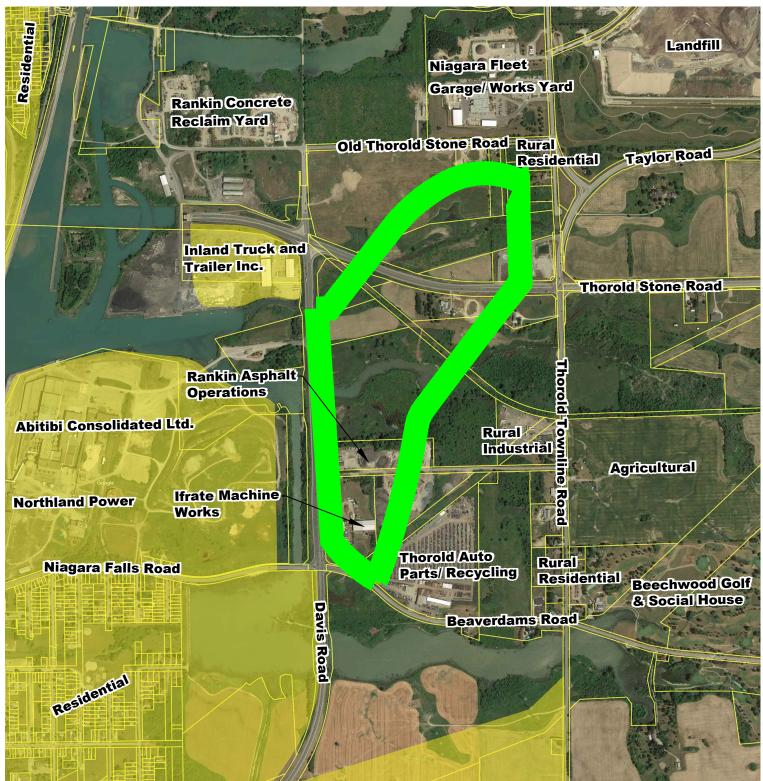
Upper's Quarry, City of Niagara Falls, Region of Niagara, Ontario



& LANDSCAPE

ARCHITECTURE

230-7050 WESTON ROAD WOODBRIDGE, ON, L4L 8G7 P: 905 761 5588 F: 905 761 5589 | WWW.MHBCPLAN.COM



Data Source: Google Maps Imagery 2019; Niagara Region Navigator Interactive Mapping (Accessed March 3, 2020)

Location Map Alternative Site Area 1

Upper's Quarry, City of Niagara Falls, Region of Niagara, Ontario

LEGEND

Alternative Site Area (±43.93ha)

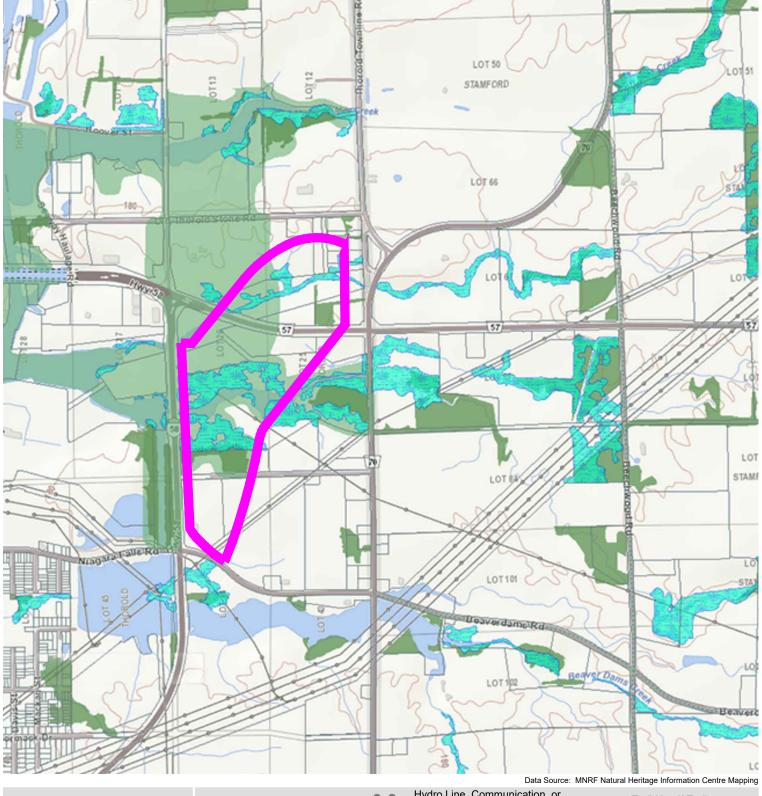
Urban Area

DATE: February 3, 2023

SCALE 1:12 000







Alternative Site Area 1

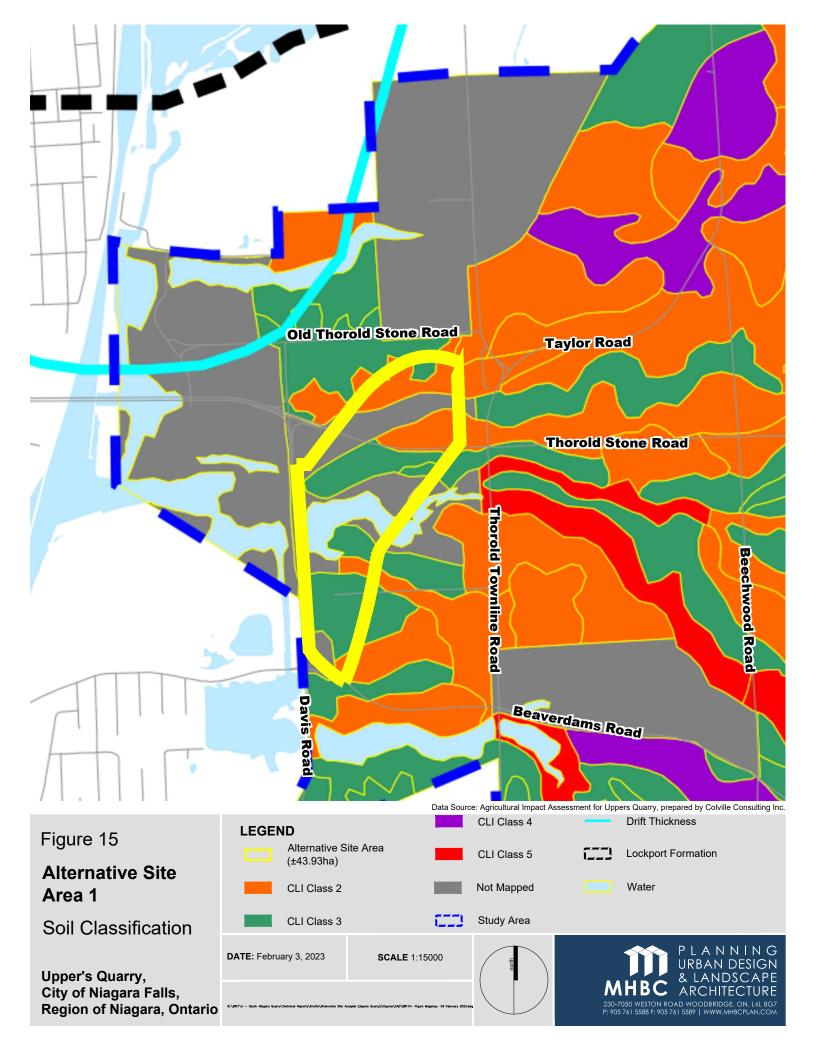
MNRF Natural Heritage Information Centre Mapping

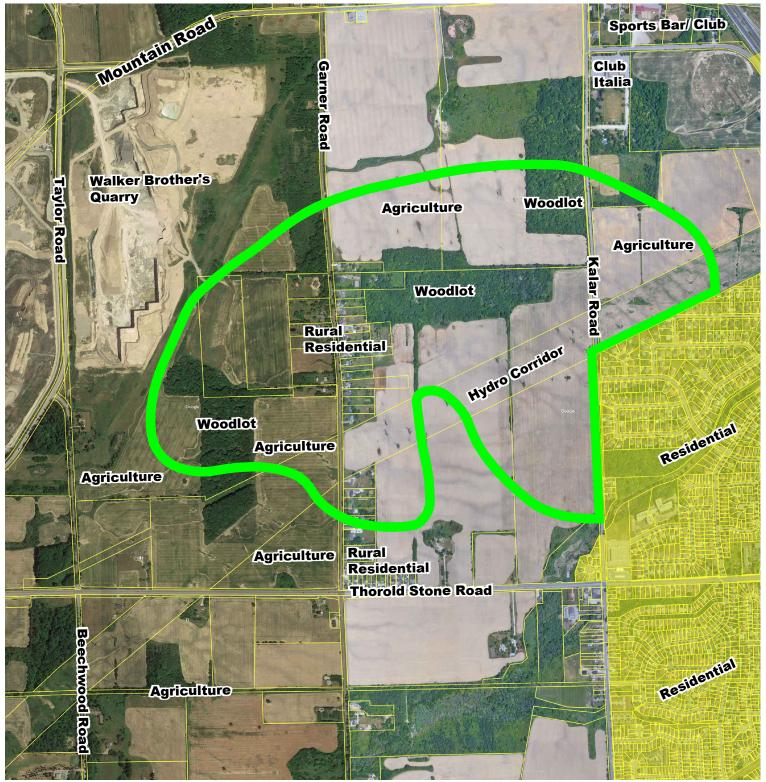
Upper's Quarry, City of Niagara Falls, Region of Niagara, Ontario



ARCHITECTURE

230-7050 WESTON ROAD WOODBRIDGE, ON, L4L 8G7 P: 905 761 5588 F: 905 761 5589 | WWW.MHBCPLAN.COM





Data Source: First Base Solutions Aerial Flown 2016; Niagara Region Navigator Interactive Mapping (Accessed March 3, 2020)

Location Map Alternative Site Area 2

Upper's Quarry, City of Niagara Falls, Region of Niagara, Ontario

LEGEND

Alternative Site Area (±209.33ha)

Urban Area (City of Niagara Falls)

DATE: February 3, 2023

SCALE 1:15000





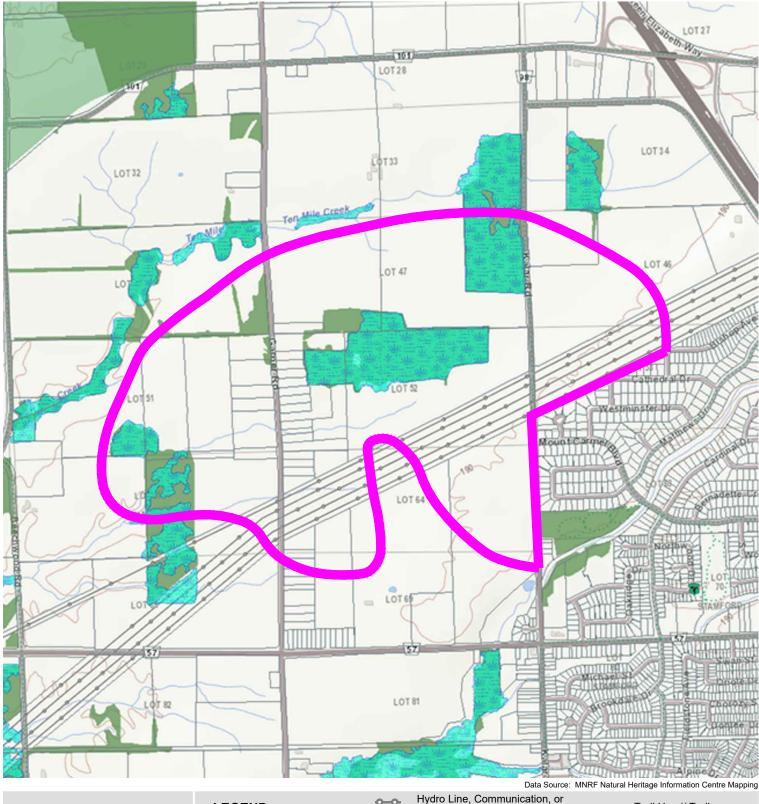


Figure 17 Alternative Site 2

MNDEN (III "

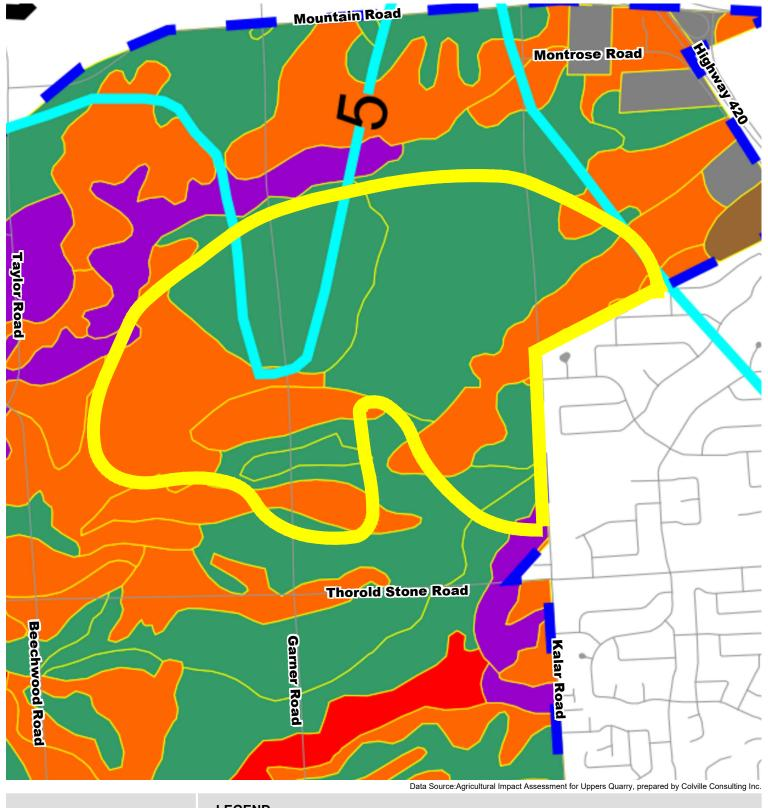
MNRF Natural Heritage Information Centre Mapping

Upper's Quarry, City of Niagara Falls, Region of Niagara, Ontario



& LANDSCAPE ARCHITECTURE

230-7050 WESTON ROAD WOODBRIDGE, ON, L4L 8G7 P: 905 761 5588 F: 905 761 5589 | WWW.MHBCPLAN.COM



LEGEND Figure 18 Alternative Site Area Not Mapped CLI Class 3 (±209.33ha) **Alternative Site** CLI Class 1 CLI Class 4 Study Area Area 2 CLI Class 2 CLI Class 5 Soil Classification **Drift Thickness** ANNING DATE: February 3, 2023 **SCALE** 1:15000 Upper's Quarry, LANDSCAPE City of Niagara Falls, 230-7050 WESTON ROAD WOODBRIDGE, ON, L4L 8G7 P: 905 761 5588 F: 905 761 5589 | WWW.MHBCPLAN.COM Region of Niagara, Ontario